



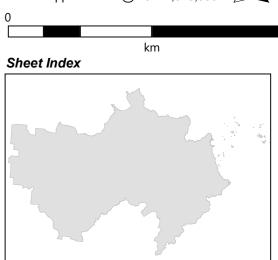
#### DIGITAL CADASTRAL DATA VASE - BOUNDARY & TERRAIN INFORMATION.

Based on or contains data provided by the State of Queensland (Department of Natural Resources and Mines) [2017 to 2019]. In consideration of the State permitting use of this data you acknowledge and agree that the State gives no warranty in relation to the data (including accuracy, reliability, completeness, currency or suitability) and accepts no liability (including without limitation liability in negligence) for any loss, damage or costs (including consequential damage) relating to any use of the data. Data must not be used for direct marketing or be used in breach of the privacy laws.

Geocentric Datum of Australia (GDA94)

#### Version: 1.1 Gazettal Date: 01/07/2024





Workforce Accommodation Locations - SFM 1 Isaac Region

### Approx Scale @ A3 1:1,520,000

500





#### Isaac Regional Council Planning Scheme Workforce Accommodation Locations Strategic Frameworks Map Rural Areas (north-west)

Workforce Accommodation Locations

Cadastral Boundary

Local Government Boundary

Waterway

0

— Major Roads

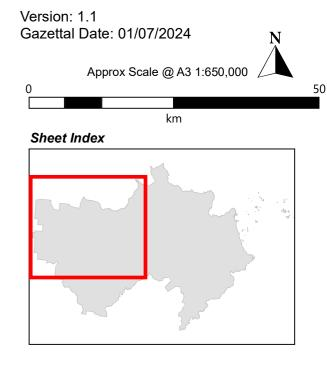
- Railway Network

Note: Where overlays do not appear on the map, the overlay does not apply within the area.

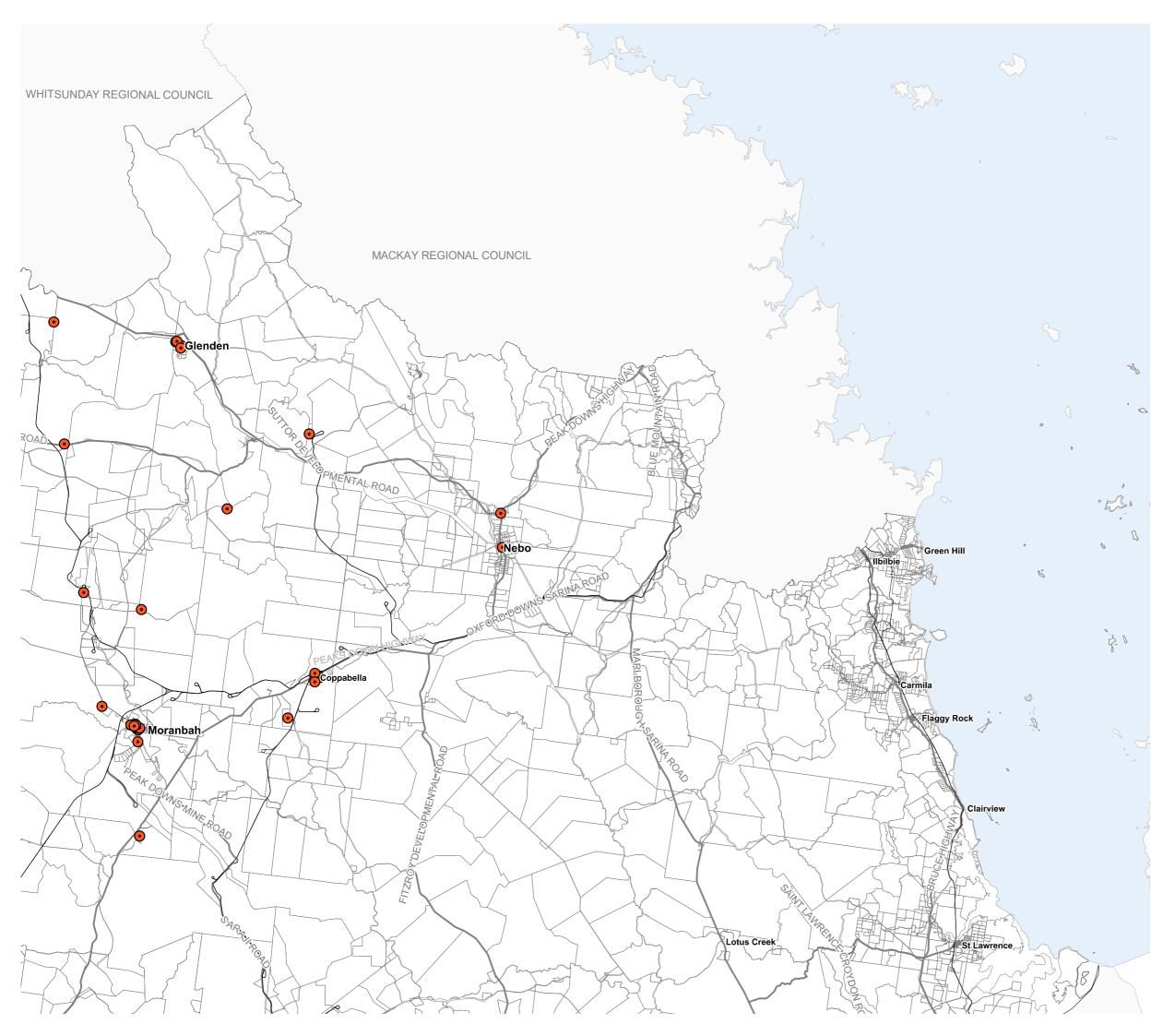
# DIGITAL CADASTRAL DATA VASE - BOUNDARY & TERRAIN


Based on or contains data provided by the State of Queensland (Department of Natural Resources and Mines) [2017 to 2019]. In consideration of the State permitting use of this data you acknowledge and agree that the State gives no warranty in relation to the data (including accuracy, reliability, completeness, currency or suitability) and accepts no liability (including without limitation liability in negligence) for any loss, damage or costs (including consequential damage) relating to any use of the data. Data must not be used for direct marketing or be used in breach of the privacy laws.

Geocentric Datum of Australia (GDA94)



Workforce Accommodation Locations - SFM 1.1 Rural Areas (north-west)

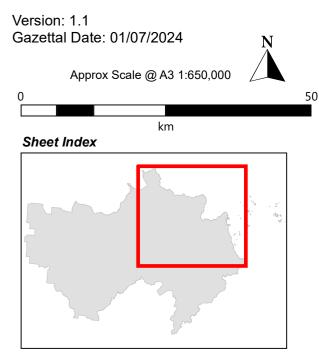




#### DIGITAL CADASTRAL DATA VASE - BOUNDARY & TERRAIN INFORMATION.

Based on or contains data provided by the State of Queensland (Department of Natural Resources and Mines) [2017 to 2019]. In consideration of the State permitting use of this data you acknowledge and agree that the State gives no warranty in relation to the data (including accuracy, reliability, completeness, currency or suitability) and accepts no liability (including without limitation liability in negligence) for any loss, damage or costs (including consequential damage) relating to any use of the data. Data must not be used for direct marketing or be used in breach of the privacy laws.

Geocentric Datum of Australia (GDA94)



Workforce Accommodation Locations - SFM 1.2 Rural Areas (north-east)



ISAAC REGION Isaac Regional Council Planning Scheme Workforce Accommodation Locations Strategic Frameworks Map Rural Areas (south-east)
• Workforce Accommodation Locations
Cadastral Boundary
Local Government Boundary
Waterway
Major Roads
Railway Network

# DIGITAL CADASTRAL DATA VASE - BOUNDARY & TERRAIN INFORMATION. Based on or contains data provided by the State of Queensland

Based on or contains data provided by the State of Queensland (Department of Natural Resources and Mines) [2017 to 2019]. In consideration of the State permitting use of this data you acknowledge and agree that the State gives no warranty in relation to the data (including accuracy, reliability, completeness, currency or suitability) and accepts no liability (including without limitation liability in negligence) for any loss, damage or costs (including consequential damage) relating to any use of the data. Data must not be used for direct marketing or be used in breach of the privacy laws.

Geocentric Datum of Australia (GDA94)

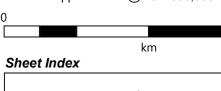
Version: 1.1 Gazettal Date: 01/07/2024

0

Approx Scale @ A3 1:650,000



50





Workforce Accommodation Locations - SFM 1.3 Rural Areas (south-east)





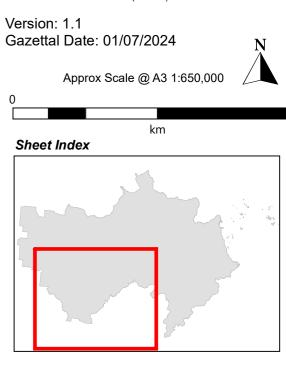
Railway Network

Note: Where overlays do not appear on the map, the overlay does not apply within the area.

#### DIGITAL CADASTRAL DATA VASE - BOUNDARY & TERRAIN INFORMATION.

Based on or contains data provided by the State of Queensland (Department of Natural Resources and Mines) [2017 to 2019]. In consideration of the State permitting use of this data you acknowledge and agree that the State gives no warranty in relation to the data (including accuracy, reliability, completeness, currency or suitability) and accepts no liability (including without limitation liability in negligence) for any loss, damage or costs (including consequential damage) relating to any use of the data. Data must not be used for direct marketing or be used in breach of the privacy laws.

Geocentric Datum of Australia (GDA94)



50

Workforce Accommodation Locations - SFM 1.4 Rural Areas (south-west)





#### Isaac Regional Council Planning Scheme Workforce Accommodation Locations Strategic Frameworks Map Moranbah

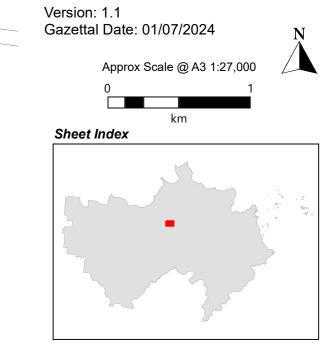
•	Workforce Accommodation Locations
	Cadastral Boundary
	Local Government Boundary
	Waterway
	-Major Roads
	- Railway Network

Note: Where overlays do not appear on the map, the overlay does not apply within the area.

#### DIGITAL CADASTRAL DATA VASE - BOUNDARY & TERRAIN INFORMATION.

Based on or contains data provided by the State of Queensland (Department of Natural Resources and Mines) [2017 to 2019]. In consideration of the State permitting use of this data you acknowledge and agree that the State gives no warranty in relation to the data (including accuracy, reliability, completeness, currency or suitability) and accepts no liability (including without limitation liability in negligence) for any loss, damage or costs (including consequential damage) relating to any use of the data. Data must not be used for direct marketing or be used in breach of the privacy laws.

Geocentric Datum of Australia (GDA94)



Workforce Accommodation Locations - SFM 1.5 Moranbah





## Isaac Regional Council Planning Scheme Workforce Accommodation Locations Strategic Frameworks Map Clermont

Workforce Accommodation Locations

Cadastral Boundary

Local Government Boundary

Waterway

0

-Major Roads

- Railway Network

Note: Where overlays do not appear on the map, the overlay does not apply within the area.

# DIGITAL CADASTRAL DATA VASE - BOUNDARY & TERRAIN INFORMATION.

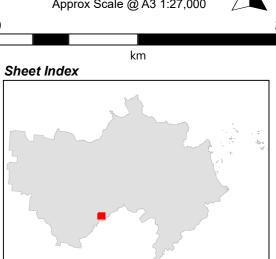
Based on or contains data provided by the State of Queensland (Department of Natural Resources and Mines) [2017 to 2019]. In consideration of the State permitting use of this data you acknowledge and agree that the State gives no warranty in relation to the data (including accuracy, reliability, completeness, currency or suitability) and accepts no liability (including without limitation liability in negligence) for any loss, damage or costs (including consequential damage) relating to any use of the data. Data must not be used for direct marketing or be used in breach of the privacy laws.

Geocentric Datum of Australia (GDA94)

#### Version: 1.1 Gazettal Date: 01/07/2024

0





Workforce Accommodation Locations - SFM 1.6 Clermont



RE Isaac R Work	Ended States of the second sta
0	Workforce Accommodation Locations
	Cadastral Boundary
	Local Government Boundary
	Waterway
	-Major Roads

— Railway Network

Note: Where overlays do not appear on the map, the overlay does not apply within the area.

DIGITAL CADASTRAL DATA VASE - BOUNDARY & TERRAIN INFORMATION. Based on or contains data provided by the State of Queensland

Based on or contains data provided by the State of Queensland (Department of Natural Resources and Mines) [2017 to 2019]. In consideration of the State permitting use of this data you acknowledge and agree that the State gives no warranty in relation to the data (including accuracy, reliability, completeness, currency or suitability) and accepts no liability (including without limitation liability in negligence) for any loss, damage or costs (including consequential damage) relating to any use of the data. Data must not be used for direct marketing or be used in breach of the privacy laws.

Geocentric Datum of Australia (GDA94)

Version: 1.1 Gazettal Date: 01/07/2024

Approx Scale @ A3 1:27,000



2

0 Sheet Index

> Workforce Accommodation Locations - SFM 1.7 Nebo





#### Isaac Regional Council Planning Scheme Workforce Accommodation Locations Strategic Frameworks Map Glenden

0	Workforce Accommodation Locations
	Cadastral Boundary
	Local Government Boundary
	Waterway
	Major Roads
	- Railway Network

Note: Where overlays do not appear on the map, the overlay does not apply within the area.

DIGITAL CADASTRAL DATA VASE - BOUNDARY & TERRAIN INFORMATION.

Based on or contains data provided by the State of Queensland (Department of Natural Resources and Mines) [2017 to 2019]. In consideration of the State permitting use of this data you acknowledge and agree that the State gives no warranty in relation to the data (including accuracy, reliability, completeness, currency or suitability) and accepts no liability (including without limitation liability in negligence) for any loss, damage or costs (including consequential damage) relating to any use of the data. Data must not be used for direct marketing or be used in breach of the privacy laws.

Geocentric Datum of Australia (GDA94)



Workforce Accommodation Locations - SFM 1.8 Glenden

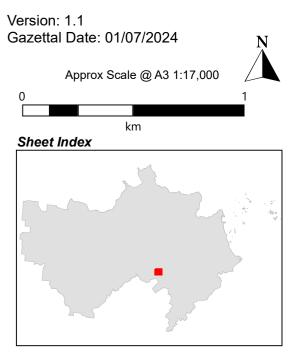


RE Isaac R	AAC Control of the second seco
0	Workforce Accommodation Locations
	Cadastral Boundary
	Local Government Boundary
	Waterway
	Major Roads
	- Railway Network

DIGITAL CADASTRAL DATA VASE - BOUNDARY & TERRAIN INFORMATION.

Based on or contains data provided by the State of Queensland (Department of Natural Resources and Mines) [2017 to 2019]. In consideration of the State permitting use of this data you acknowledge and agree that the State gives no warranty in relation to the data (including accuracy, reliability, completeness, currency or suitability) and accepts no liability (including without limitation liability in negligence) for any loss, damage or costs (including consequential damage) relating to any use of the data. Data must not be used for direct marketing or be used in breach of the privacy laws.

Geocentric Datum of Australia (GDA94)



Workforce Accommodation Locations - SFM 1.9 Dysart



<b>ISAAC</b> REGION	ľ	
REGION		

#### Isaac Regional Council Planning Scheme Workforce Accommodation Locations Strategic Frameworks Map Middlemount

Workfor	ce Accommod	dation Locations

Cadastral Boundary

Local Government Boundary

Waterway

Major Roads

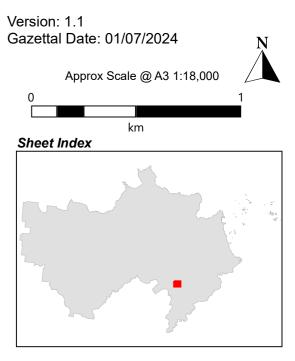
- Railway Network

Note: Where overlays do not appear on the map, the overlay does not apply within the area.

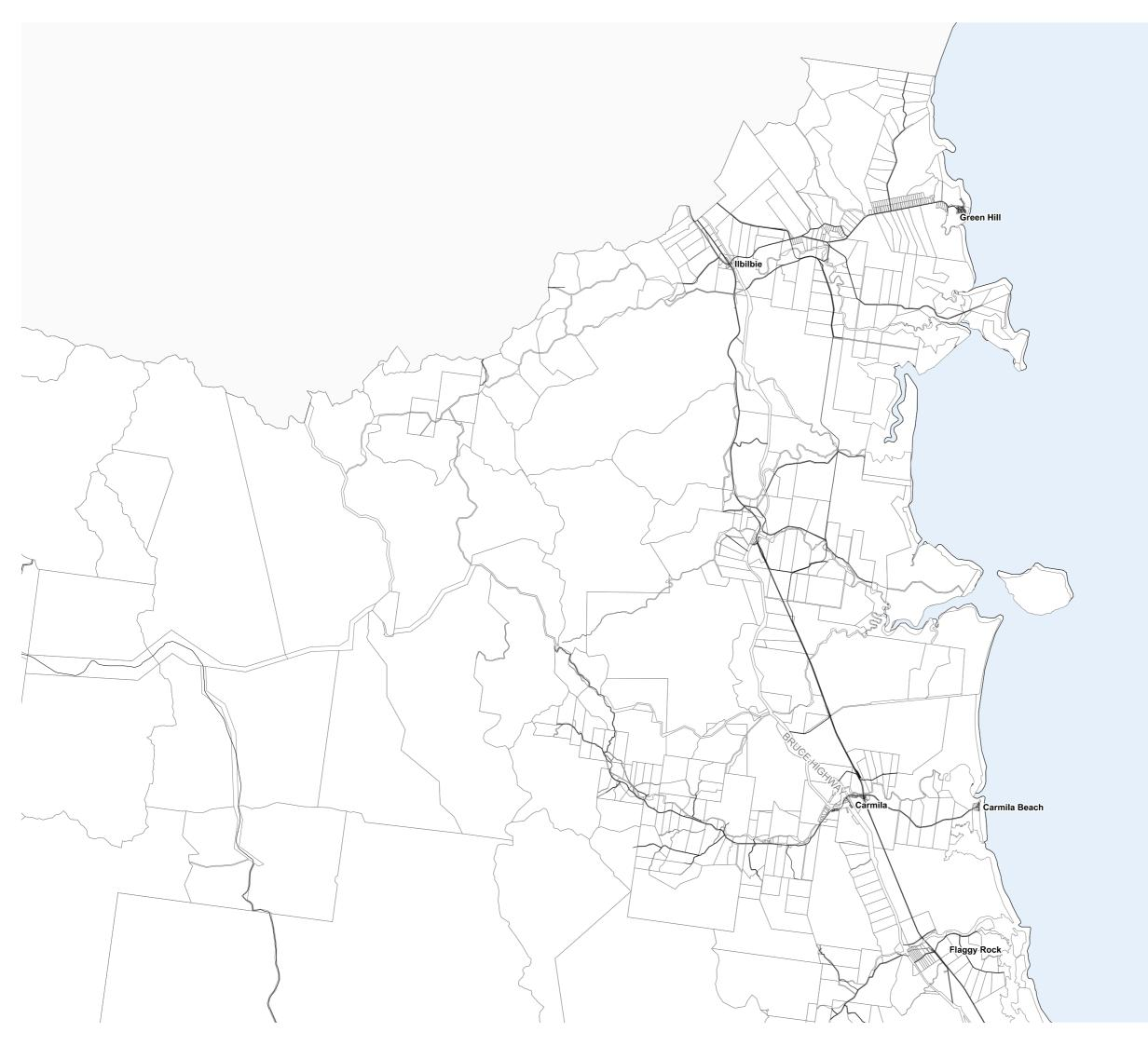
#### DIGITAL CADASTRAL DATA VASE - BOUNDARY & TERRAIN INFORMATION.

Based on or contains data provided by the State of Queensland (Department of Natural Resources and Mines) [2017 to 2019]. In consideration of the State permitting use of this data you acknowledge and agree that the State gives no warranty in relation to the data (including accuracy, reliability, completeness, currency or suitability) and accepts no liability (including without limitation liability in negligence) for any loss, damage or costs (including consequential damage) relating to any use of the data. Data must not be used for direct marketing or be used in breach of the privacy laws.

Geocentric Datum of Australia (GDA94)



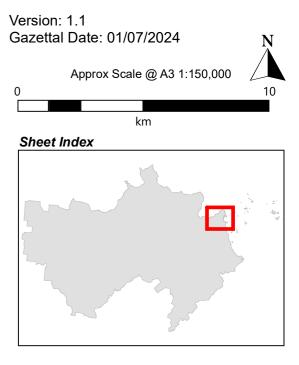
Workforce Accommodation Locations - SFM 1.10 Middlemount



ISAAC REGION ISAAC REGION ISAAC REGION ISAAC Regional Council Planning Scheme Workforce Accommodation Locations Strategic Frameworks Map Coastal Area (north)
• Workforce Accommodation Locations
Cadastral Boundary
Local Government Boundary
Waterway
Major Roads
Railway Network

DIGITAL CADASTRAL DATA VASE - BOUNDARY & TERRAIN INFORMATION. Based on or contains data provided by the State of Queensland (Department of Natural Resources and Mines) [2017 to 2019]. In consideration of the State permitting use of this data you acknowledge and agree that the State gives no warranty in relation to the data (including accuracy, reliability, completeness, currency or suitability) and accepts no liability (including without limitation liability in negligence) for any loss, damage or costs (including consequential damage) relating to any use of the data. Data must not be used for direct marketing or be used in breach of the privacy laws.

Geocentric Datum of Australia (GDA94)



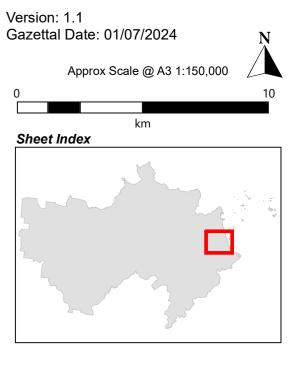
Workforce Accommodation Locations - SFM 1.11 Coastal Area (north)



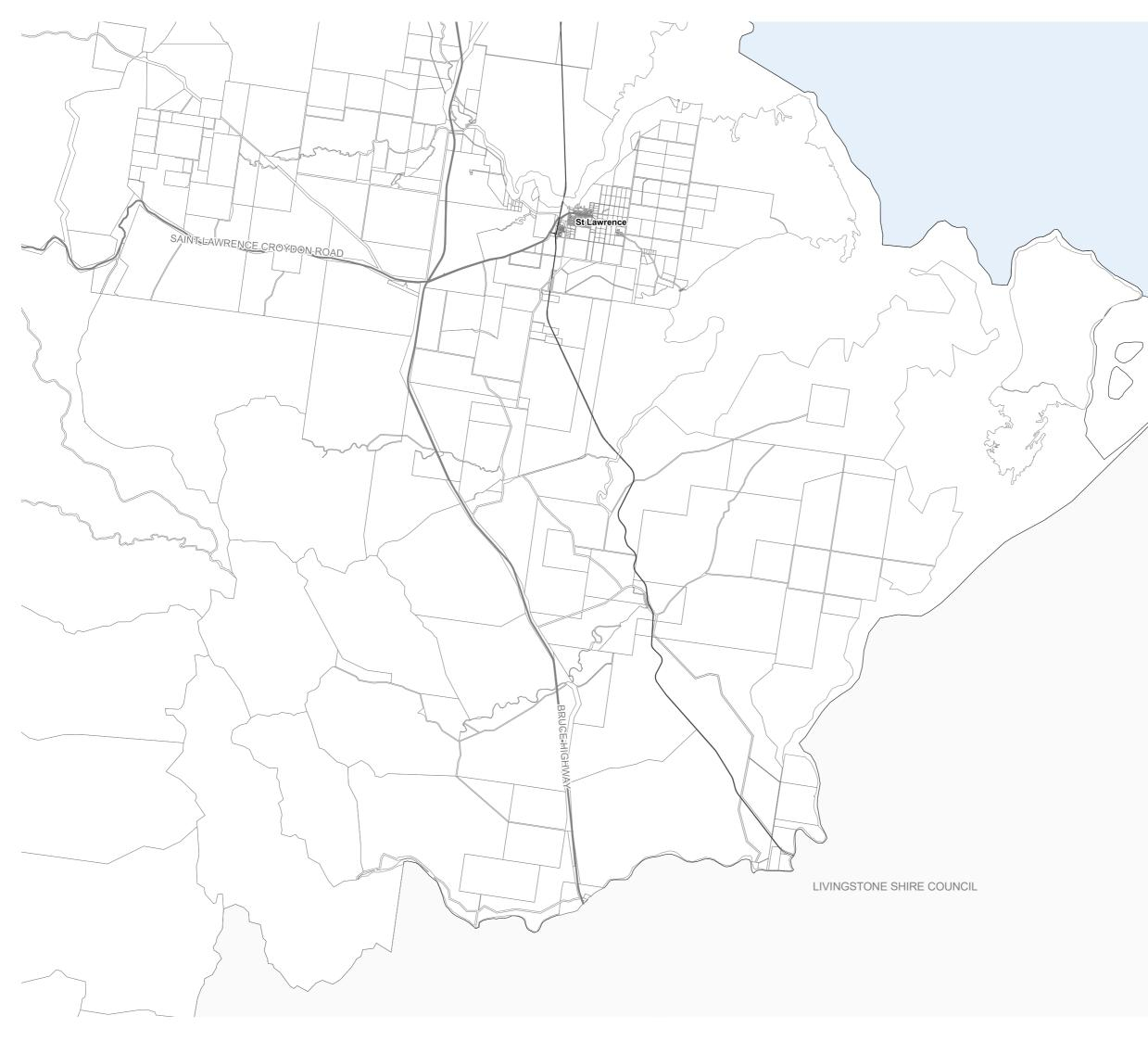
R	Regional Council Planning Scheme kforce Accommodation Locations Strategic Frameworks Map Coastal Area (central)
0	Workforce Accommodation Locations
	Cadastral Boundary
	Local Government Boundary
	Waterway
	– Major Roads
	– Railway Network

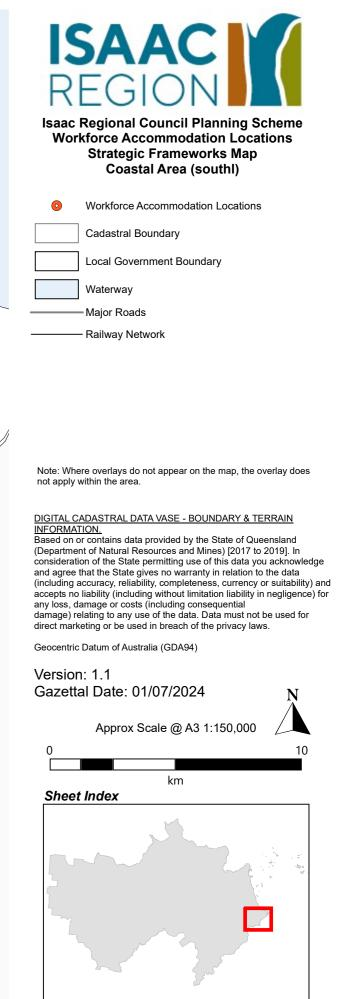
DIGITAL CADASTRAL DATA VASE - BOUNDARY & TERRAIN INFORMATION. Based on or contains data provided by the State of Queensland (Department of Natural Resources and Mines) [2017 to 2019]. In consideration of the State permitting use of this data you acknowledge and agree that the State gives no warranty in relation to the data (including accuracy, reliability, completeness, currency or suitability) and accepts no liability (including without limitation liability in negligence) for any loss, damage or costs (including consequential damage) relating to any use of the data. Data must not be used for direct marketing or be used in breach of the privacy laws.

Geocentric Datum of Australia (GDA94)



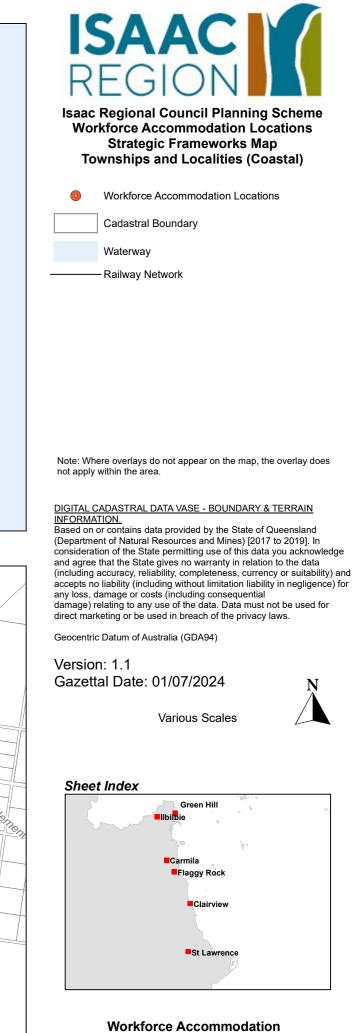
Workforce Accommodation Locations - SFM 1.12 **Coastal Area (central)** 





Workforce Accommodation Locations - SFM 1.13 Coastal Area (south)

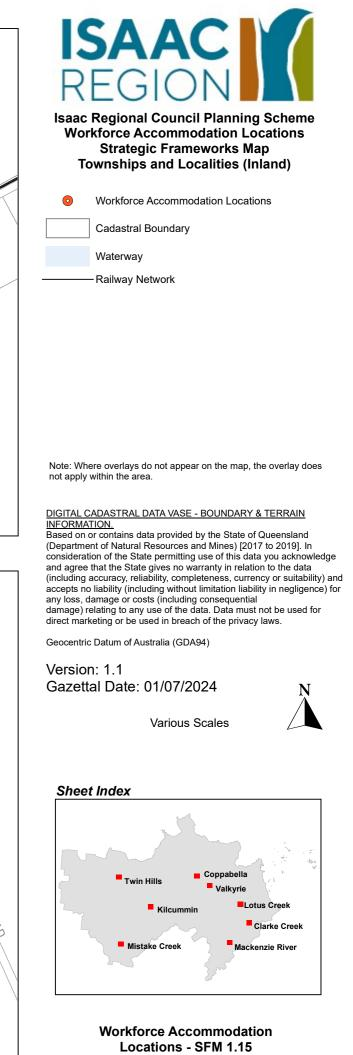




Locations - SFM 1.14 **Townships and Localities (Coastal)** 

H





Townships and Localities (Inland)